## FINAL APPLICATION City of Denton Historic Landmark



DCAD Legal description: Carroll Park Blk 1 Lot 9(n165' Of W10'),10(n165') Present use: Residence; NR3 Zoning

- Name of owner(s): William & Angela Matthews
  - Address: 619 Pearl Street, Denton, TX 76201
  - Phone number: (940) 465-0848

E-Mail: billy.matthews@verizon.net

BillyMatthews

Signature of Owners

#### Original Construction Details:

- 1) Date(s) of construction: 1917
- 2) Original owner's name: Raymond T. and Iris B. May
- 3) Detailed history of this address and the people associated with the home (Attachment A)
- 4) Documentation to verify this history (Attachment B)
- 5) Architect (if known): n/a
- 6) Builder (if known):

I.N. (Isaac Newton) Burgoon (10/13/1878 – 11/30/1935) Ike was prolific builder with homes built from at least 1909 until 1930. Ike Burgoon was the great uncle of Weldon Burgoon, owner of Weldon's Saddle Shop.



7) Architectural Style:

Craftsman Bungalow Style (Cross-gabled with double frontfacing gables; exposed rafter tails and triangular knee braces at gables; porch supported by brick columns.)

## Attachment A:

#### Narrative on the history, owners and knowledge of this structure

The Craftsman style bungalow home at 619 Pearl was built in 1917 by I.N. (Isaac Newton) Burgoon (October 13, 1878 – November 30, 1935), for Raymond T. and Iris B. May. Raymond Toombs (R.T.) May (May 24, 1880 – August 19, 1948) worked for the Alliance Mill Company which became Morrison Milling Company in 1936.

Born in Senoa, Georgia, R.T. May moved to Denton with his parents. He met and married Iris Bratcher May of Denton (October 26, 1882 – June 22, 1956). In the 1920 and 1930 census, he lists himself as working as a "rate man" in a mill and as a miller and the 1923 Denton city director lists him as Assistant Manager of Alliance Mill Company. The "1923 Bridge Club" and the art department of the Ariel Club were hosted by Iris regularly in their home for years. In 1927, the May's won 2nd place in Christmas home decoration contest.

During the 1940 census, May identifies himself as a real estate agent. He and his wife purchased a large number of lots in the Carroll Park Addition and began selling these lots for others families to purchase for the construction of their home. The May's lived in their home from 1917 to 1956. Their son, R. T. May, Jr., worked in the Denton city engineering department and many of his surveys can be found in the county records.

R. T. May Jr. inherited the home from his mother and immediately sold the home to Pearl & Edna Belcher in 1956. Pearl Belcher was an area farmer that became a taxi driver in later years. He served as a trustee to the Plainview school district during the 1930 until 1936. The Belcher's owned the home until 1970.

#### Attachment B:

Documentation to verify importance (support for Attachment A)

Work on the new home of R. T. May on Pearl street will begin Thursday. the Burgoon is the contractor.

> The 1923 Bridge Club will meet with Mrs. R. T. May, 619 Pearl Street, at 2:30.

# AWARDS MADE IN Decorated Yard Contest Friday

The yard of W. R. Lakey, 520 Carrier Street, was awarded first prize in the Kiwanis Club decorated yard campaign, it was announced by Dr. C. H. Hancock, chairman of the club committee in charge of the campaign. The yard of R. T. May, 619 Pearly Street, was given second place and that of Misses Jessie and Lillian Humphreys, 1204 Bell Avenue, was given third in the contest. The yards were judged Friday night. **Events** Tomorrow

The art department of the Ariel Club will meet at the home of Mrs. R. T. May, 619 Pearl Street, at 3 o'clock, with Mrs. Fred Minor assistant hostess.

Isaac N. Burgoon Buried Sunday

Funeral services for Isaac Newton Burgoon, 56; who died: Saturday afternoon, were held at the Old Alton cemetery Sunday afternoon at 1:30, conducted by Rev. Luther C. Peak, pastor of the Fundamentalist Baptist Church.

He was born in Denton County Oct. 13, 1879. He married Miss Dallas Milligan Oct. 24, 1904, and of this union three sons survive. They are Buford and Claude Burgoon of Roosevelt, Ok., and Roy Burgoon of Fort Worth.

In 1924 he married Mrs. Lillie Vance A step-son, Fred Vance, of Denton survives.

Surviving brothers and sisters are Mrs. R. M. Dobbins, C. J. Burgoon and G. W. Burgoon of Denton, Mrs. B. F. Savage of Lewisville, and Mrs. Emma Hall of Hatch, N. M. Two half-sisters and one half-brother, all of Ohio, also survive.

Burgoon had been sick for some time, having suffered a stroke of paralysis after being struck by a falling hammer while employed as a carpenter on a building here several weeks ago.

5

## County Board Names Plainview Trustee

The resignation of Pearl Belcher as a trustee of the Plainview school district was accepted at a meeting of the Denton County School Board, Monday afternoon in the office of County Superintendent R. L. Proffer, and Henry Ross was appointed by the board to fill Belcher's unexpired term.

BEAUTIFUL Carroll Park lots for sale, nothing under 75-ft. front. If interested see R. T. May, exclusive agent, at 619 Pearl, Phone 771, 910

## Attachment C

List the ownership title from original to present owner.

Attach copies of each instrument where possible.

List of owners:

• Original builders and owners: • Raymond T. & Iris B. May • Land purchased in 1914; Home built in 1917 o 1917 – 1956 4/20/1914 Warranty Deed Emory, Arthur/Green, A.A. Jr. May, Raymond T. DOC# 77001665 \$825 Second owners: • Pearl & Edna Belcher ○ **1956 – 1970** 9/1/1956 Affidavit of Heirship May, Iris B. (Decd.) May, R.T., Jr. DOC# 4724 9/1/1956 Warranty Deed May, R.T., Jr. Belcher, Pearl & Edna O. DOC# 4725 Third owners: • Charlie & Janice Cunningham ○ 1970 – 1971 2/17/1970 WD Belcher, Edna O. Cunningham, Charlie M. & Janice A. DOC#1381 Fourth owners: • Ruth & W. Howard Floyd o **1971 - 1979** 10/26/1971 WD Cunningham, Charlie M. & Janice A. Floyd, Ruth & W. Howard DOC#14524 Fifth owners: • Monk Clearman o **1970 – 1979** 2/7/1979 Warranty Deed Floyd, Ruth & W. Howard Clearman, Monk DOC#3776 Sixth Owner: David Vanderlann o **1979 – 1980** 6/26/1979 Warranty Deed Vanderlaan, David J. Clearman, Monk DOC#18481

- Seventh Owner:
  - Michael J.Hathcoat and Marla R Smith
  - o **1980 1983**

10/03/1980 WD David J. & Jimmie Vanderlaan Hathcoat, Michael J./ Smith, Marla R. DOC# 28744

- Eighth Owner:
  - o Dorothy B. & Heather K. Hardy
  - o **1983 1994**

1/1/1983 WD Hathcoat, Michael J./Smith, Marla R to Dorothy B. & Heather K. Hardy; 1247 -

1/15/1987 WD Robert L, Robert V, Heather K. Hardy Dorothy B. Hardy Trust DOC#3259

1/26/1987 Conversion Hardy, Heather K Hardy, Heather K 2073 -0049

• Ninth Owner:

426

- David Biles
- o **1994 2001**

9/9/1994 Warranty Deed Hardy, Heather K Biles, David W 94-0070077

- Tenth Owner:
  - William H & Angela H Matthews
  - o **2001 present**

9/27/2001 General WD Biles, David W Matthews, William H & Angela H 01-102085

12/11/2013 Warranty Deed Matthews, William H & Angela H Delmar Development Llc 2013-145627

#### 619 Pearl Warranty Deed – April 1, 1914

DR VOL 00124 PAGE 577

ARRANTY DEED RECORD—With Vendor's Lien—Single an	nd Joint Acknowledgment.	
1,00) each the first haym	State of leave for and in cons	sideration of the sum of DOLLARS, as follows: wich is herety promisery (10 I delare intrest at
t tract or parcel of la entre State of De av being No 9 latendung the du rol aldition to the Eller conted in Volume 75 of fully des chied as fello nor of said the northabort of nor of said lot no. 10 Shy mar of said lot no. 10 Shy mar of said lot no. 10 Shy mar of said lot no. 10 She made and accepted show	no leging and fing strated in the la all of 101, 10 and 10 feet of a the he of leging and fing to the soft of the he of Jestin according to the map or plot have 170 of the Jest Regente of Denter lon we regunning at the Sutheast arms of Pear and To feet to a hogen 10 feet beyond ne with parable with the last line of a the thence thes built of the her one of the state of the fear of herming the thence the said premises should be use	A site of Caprole thereof and J.B. grathurget the Souther ast
TO HAVE AND TO HOLD The above descri	bed premises, together with all and singular the rights and appurtenances thereto in anywi	ise belonging, unto the
TO HAVE AND TO HOLD The above descri d manta of any solution is and assigns, forever; and <u>Mic</u> do herel e add premises unto the said. <u>La fore</u> But it is expressly agreed and stipulated that it briefed note and all ingrees thereon are fully p	bed premises, together with all and singular the rights and appurtenances thereto in anywi bed premises, together with all and singular the rights and appurtenances thereto in anywi by bind <i>Busadbace general</i>	ise belonging, unto the Defend, all and singular ments until the above
TO HAVE AND TO HOLD The above descri d manta of any note and assigns, forever; and may do hered and assigns, forever; and may do hered and assigns, forever; and may do hered said premises unto the said of the said for and assigns, prevent and a signaladother but it is assigns, prevent and a signaladother but it is assigns, prevent and a signaladother witnesses at Request of Grantor: THE STATE OF TEXAS, unty of all later of the said and all later of the said and and and and and and and and and and	bed premises, together with all and singular the rights and appurtenances thereto in anywi y bind Bucashace and	ise belonging, unto the Defend, all and singular ments until the above become absolute. 
TO HAVE AND TO HOLD The above descri d	bed premises, together with all and singular the rights and appurtenances thereto in anywi y bind Basseback and	ise belonging, unto the Defend, all and singular ments until the above become absolute. A. D. 191 <u>U</u> y personally appeared cuted the same for the Defendence of the same for the
TO HAVE AND TO HOLD The above descri d	bed premises, together with all and singular the rights and appurtenances thereto in anywi y bind Bacadhack and	ise belonging, unto the Defend, all and singular ments until the above become absolute. A. D. 191 <u>K</u> y personally appeared uted the same for the <b>Reflect</b> y personally appeared on the to be the person ame fully explained to instrument to be here

#### 619 Pearl Mechanic's Lien – May 17, 1917

ML VOL 00004 PAGE 97

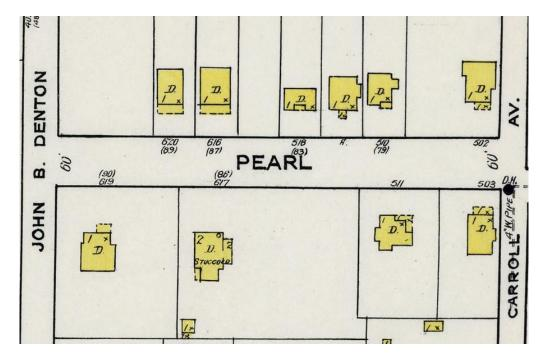
No 12665 R T May et ux to I N Burgoon. THE STATE OF TEXAS ( COUNTY OF DENTON & THIS AGREEMENT, Made and entered into on this the 17th day of May A.D.1917, between R.T. May and his wife, Ira May both of Denton County, Texas, parties of the first part and I.N. Burgoon, of said County and State, hereinafter styled Contractor, party of the second part; WITNESSETH: That for and in consideration of the mutual covenants, agreements and stipulations herein contained, the said I N Burgoon, contractor, hereby agrees and binds himself to build, erect , construct, complete and finish, in a good and workmanlike manner, according to the best of his art and skill and well and substantually according to the plans and specificate therefor furnished and here referred to and made a p part hereof, a one story five room house, containing bath, two galleries and a hall Π situated upon the following described real estate to-wit:-All that certain lot, tract or parcel of land lying and being situated in the Gounty of Denton, State of Texas being all of Lot No Ten and ten feet off of the west side of Lot No Nine extending the full length thereof in Block No one of the Carroll Park Addition to the Gity of Denton, according to the map or plat  $\geq$ 

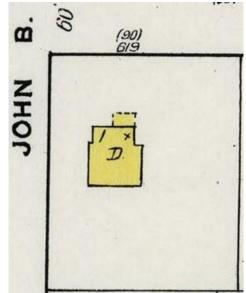
## Attachment D

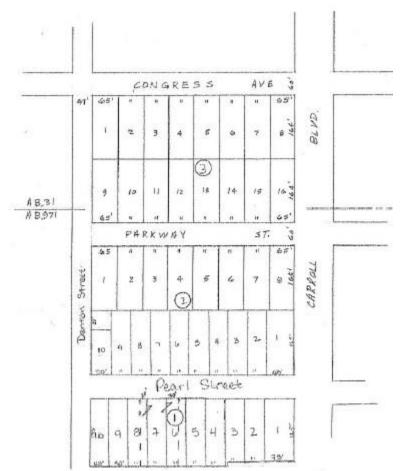
#### Surveys

Attach subdivision map or Old Town Plat; attach copies of old surveys, an old on-the-ground survey, or a current on-the-ground survey locating all improvements, easements, access to public roads, public improvements, encroachments and protrusions.

Sanborn Insurance Map - 1921 619 Pearl St. at Denton St.







Carroll Park Addition Plat

## Attachment E Exterior Photographs



## Attachment F

#### Criteria for Historical Landmark Designation

The property meets one or more of the following Historic Landmark designations:

\_\_X\_1. Character, interest or value as part of the development, heritage, cultural or a Historic District of the City of Denton, State of Texas or the United States.

\_\_\_\_\_2. Recognition as a recorded Texas historic landmark, a national landmark, or entered into the National Register of Historic Places.

\_\_\_X\_\_3. Embodiment of distinguishing characteristics of an architectural type or specimen.

\_\_\_\_\_4. Identification as the work of an architect or master builder whose individual work has influenced the development of the city.

\_\_\_X\_\_5. Embodiment of elements of architectural design, detail, materials or craftsmanship, which represent a significant architectural innovation.

\_\_\_X\_\_6. Relationship to other distinctive buildings, sites or areas which are eligible for preservation according to a plan based on architectural, historic or cultural motif.

\_\_\_\_\_7. Portrayal of the environment of a group of people in an area of history characterized by a distinctive architectural style.

<u>8</u>. Archaeological value in that it has produced or can be expected to produce data affecting theories of historic or prehistoric interest.

\_\_\_\_\_9. Exemplification of the cultural, economic, social, ethnic or historical heritage of the City, State or United States.

\_\_\_\_\_10. Location as the site of a significant historic event.

\_\_\_X\_\_11. Identification with a person or persons who significantly contributed to the culture and development of the City, State, or United States.

 $X_12$ . A building or structure that because of its location has become of value to a neighborhood, community area or the city.

13. Value as an aspect of community sentiment or public pride.

## Attachment G

I/We the undersigned, owner(s) of, or party(s) with financial interest in, all property herein described, do hereby file this, my/our petition, asking that the said property be designated as a historic landmark under the provisions of Ordinance #80-30 of the Code of Ordinances of the City of Denton, Texas.

I/We authorize the City of Denton to place a sign or signs on the above property for public notification of the proposed notification of the proposed historic designation

BillyMattheus

September 9, 2016

Name / Date

### Citations

- <sup>1</sup> Denton Record-Chronical, May 23 1917, Ike Burgoon Building the R.T. May Home.
- <sup>2</sup> DRC, May 1923, Iris Bridge Club.
- <sup>3</sup> DRC, Dec 24 1927, RT May Wins Christmas Decoration Award.
- <sup>4</sup> DRC, Nov 5 1930, Iris May Ariel Club Mtg.
- <sup>5</sup> DRC, Dec 2 1935, IN Burgoon Obituary.
- <sup>6</sup> DRC, Nov 10 1936, Pearl Belcher Resigns Plainview.
- <sup>7</sup> DRC July 21 1944, RT May Carroll Park Real Estate.