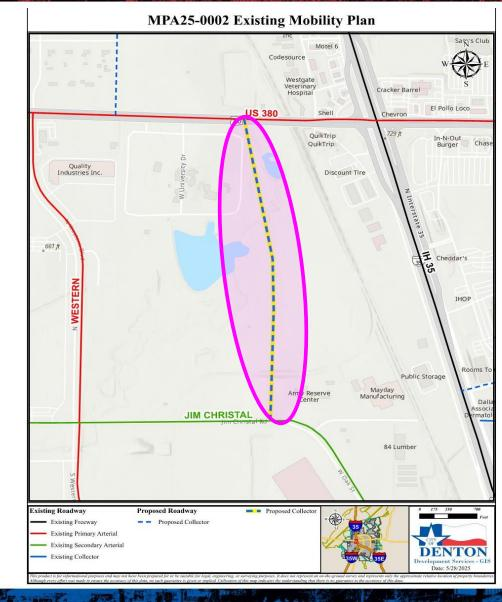


# Request

Removing a Future Collector between I-35 and Western Boulevard south of West University Drive (US 380).

#### **Location:**

West of I-35, east of Western Boulevard, south of US 380, and north of Jim Christal Road





6/17/2025 File ID: MPA25-0002b 2

## **Future Collector**

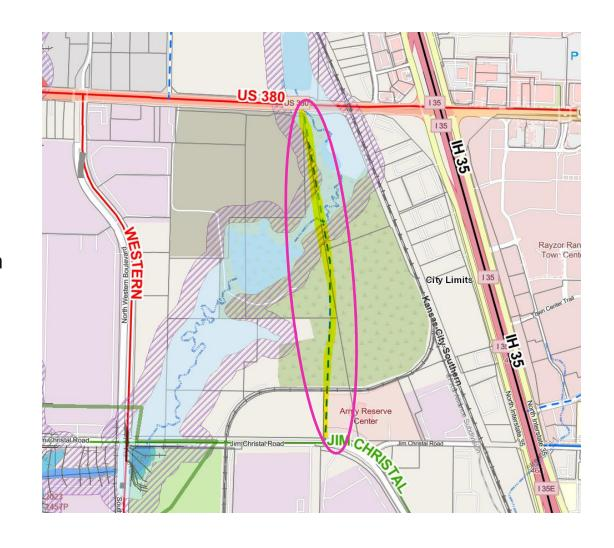
#### **Mobility Plan:**

There is a north-south Collector from US 380 Road to Jim Christal Road.

#### **Proposal:**

Removing the Future Collector

- ✓ Railroad Crossing
  - Kansas City Southern Railroad
    - Closing at least 2 existing crossing to open a new one
  - Safety
- ✓ Adverse Environmental Impact
  - Flood Plain Zone
- ✓ Roadway Capacity
  - Western Blvd and I-35





6/17/2025

File ID: MPA25-0002b

### **Approval Criteria**

#### The proposal meet the following Criteria for approval:

- ✓ Events, trends, or facts after adoption of the Comprehensive Plan have changed the City Council's original findings made upon plan adoption, and
- ✓ Events, trends, or facts after adoption of the Comprehensive Plan have changed the character or condition of an area so as to make the proposed amendment necessary
- ✓ Comprehensive Plan
  - ✓ Future land use
  - ✓ Mobility Plan





6/17/2025 File ID: MPA25-0002b

# Public Outreach

• Newspaper Ad: May 31, 2025

• Website: May 31, 2025

Property signs: May 27, 2025

2 signs

Mailed Notices: May 20, 2025

200 ft. Public Notices mailed: 18

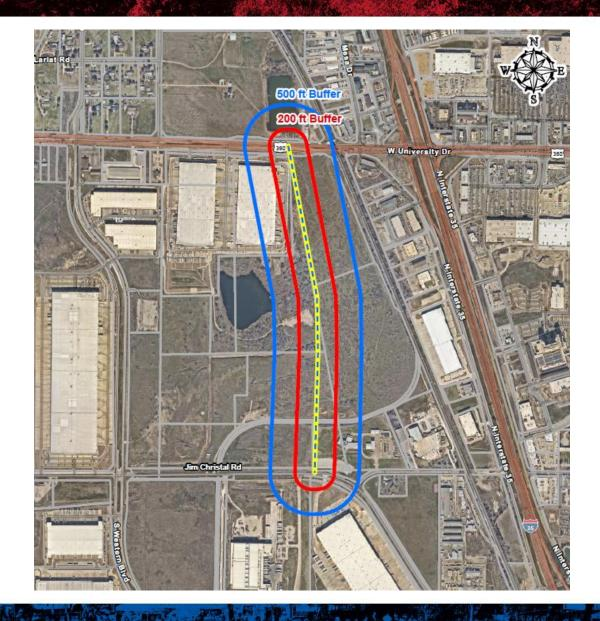
500 ft. Courtesy Notices mailed: 26

Responses:

In Opposition: 0

In Favor: 1

Neutral: 0





6/17/2025

File ID: MPA25-0002b

### **Recommendation:**

The Planning and Zoning Commission recommended approval (4-0) of the proposal.

Staff recommends **approval** of the proposal as it complies with the criteria in Section 2.7.1.D of the DDC for approval of a Comprehensive Plan Amendment.



6/17/2025 File ID: MPA25-0002b